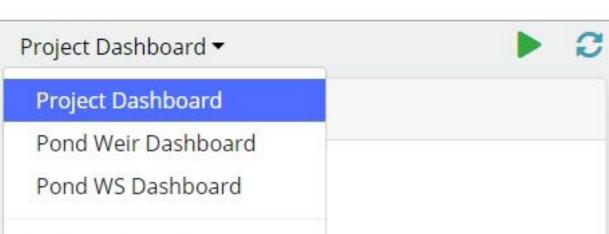


DASHBOARD

REPORT ▼

ADMIN ▼

GALLERY



+ New Dashboard

Pond Weir - G2 Rain

Field Station Weather

#### ➤ Field Station Weather X2

- Rel. Barometric Pressure
- Air Temperature
- Relative Humidity
- Dewpoint
- Wind Direction
- Wind Speed





Name	Type	Status	Event Time
Total Rain > 1 in (2hrs)	Alarm	<ul><li>Normal</li></ul>	2020-02-04 13:06:58
G2 Rain Low Power	Alarm	Normal	2020-03-05 19:00:00
Weather Station X2 Low Power	Alarm	<ul><li>Normal</li></ul>	2020-02-09 10:40:00



DASHBOARD

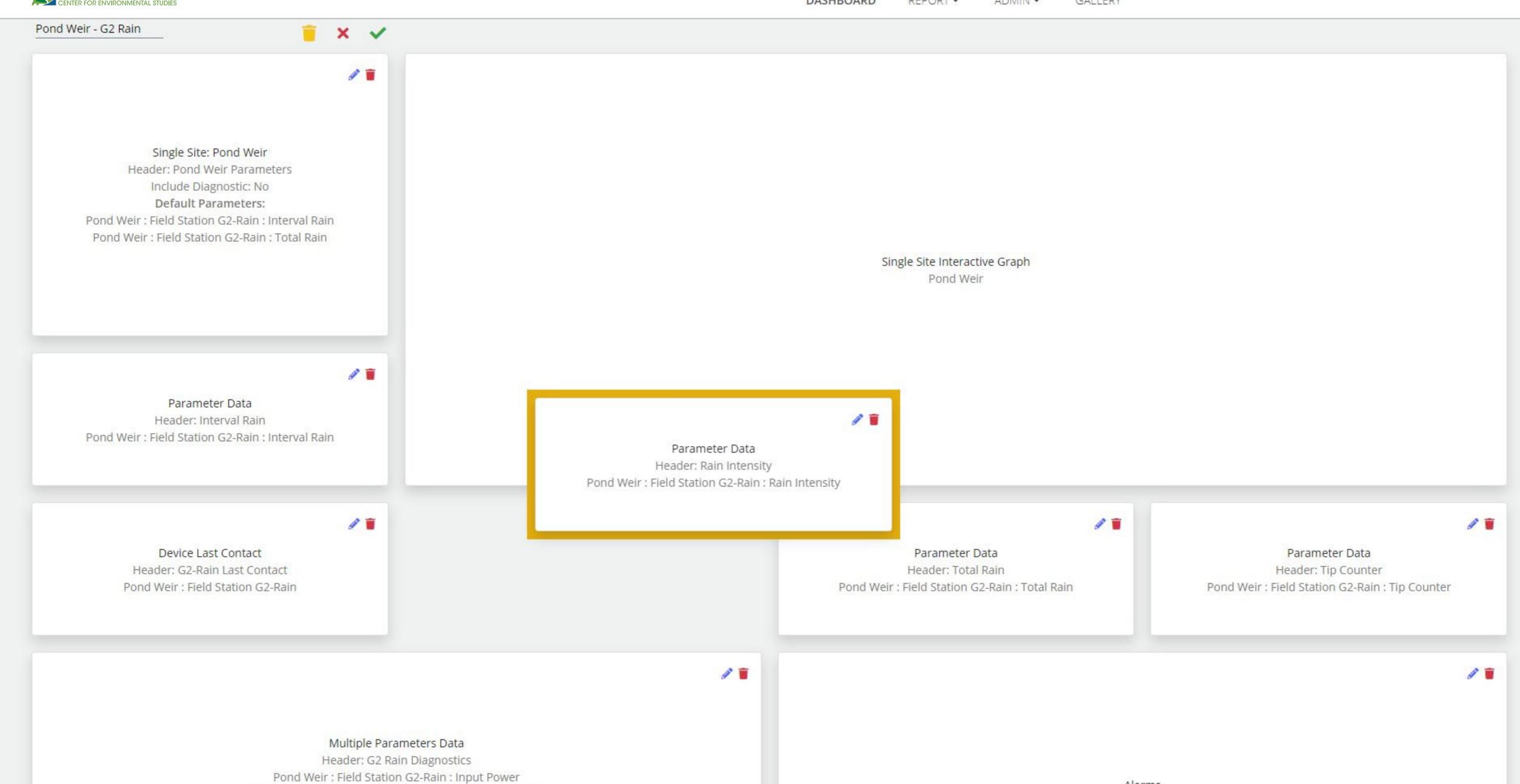
REPORT ▼

ADMIN ▼

GALLERY

Alarms

Header: Alarms



Pond Weir: Field Station G2-Rain: Internal Temperature



DASHBOARD

REPORT ▼

MIN -

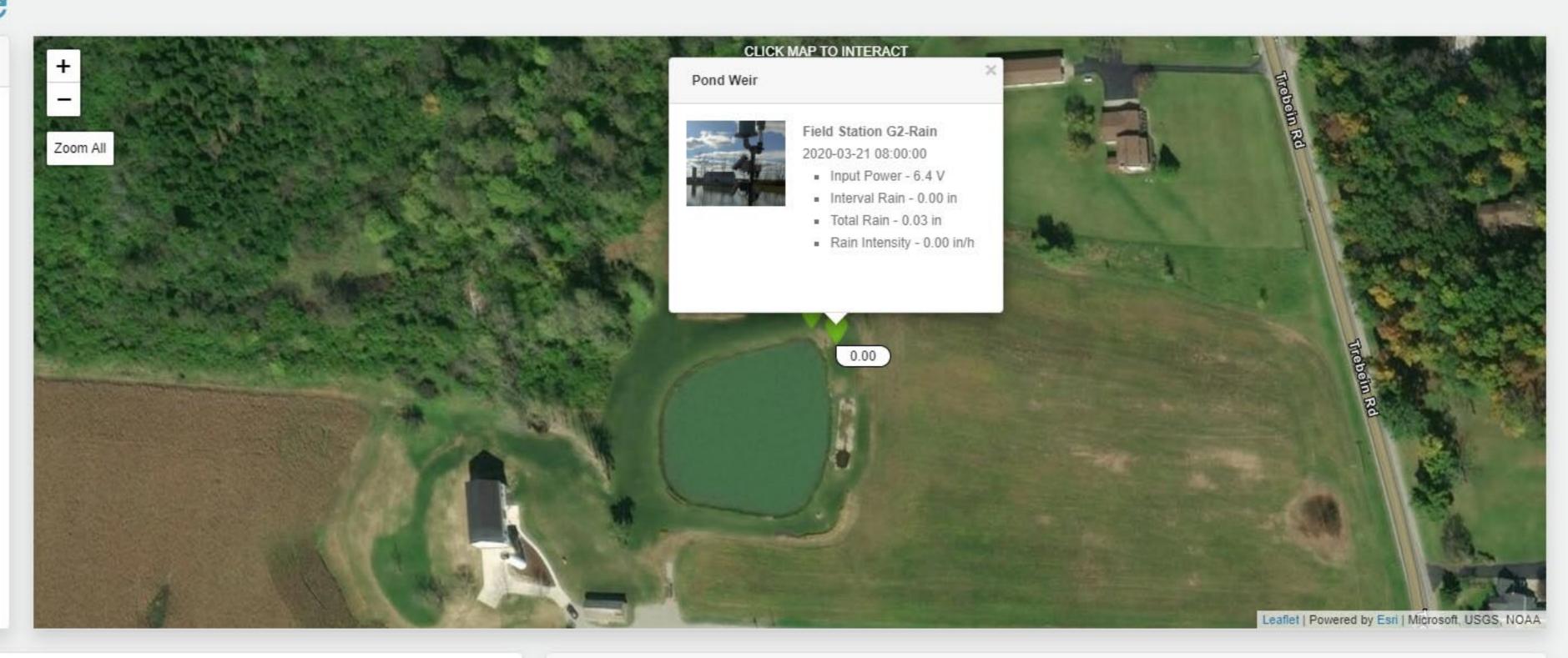
GALLERY

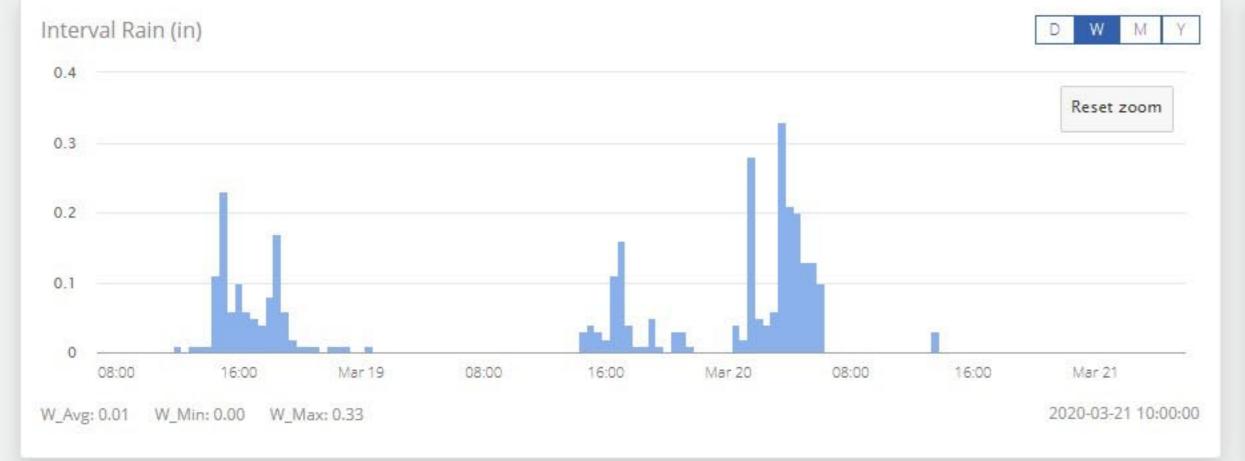


## 

### ✓ Pond Weir

- ▼ Field Station G2-Rain
  - Interval Rain
  - Total Rain
  - Rain Intensity
  - Tip Counter
- ➤ Pond WS
  - ➤ Field Station Weather X2
    - Rel. Barometric Pressure
    - Air Temperature
    - Relative Humidity
    - Dewpoint
    - Wind Direction
    - Wind Speed

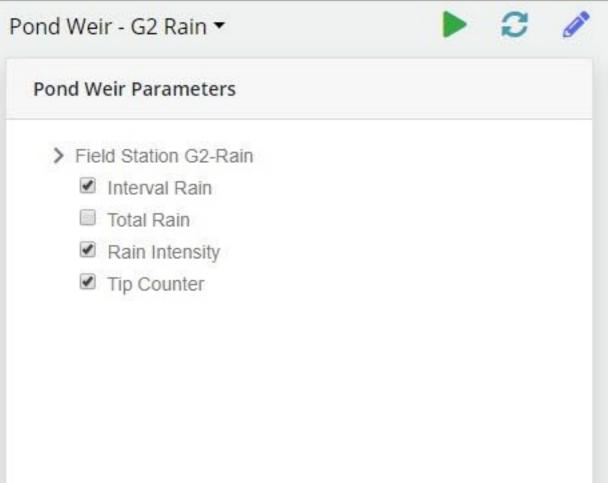


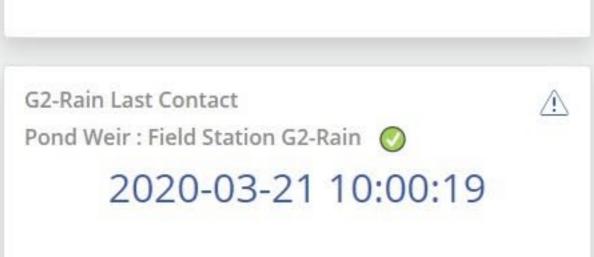


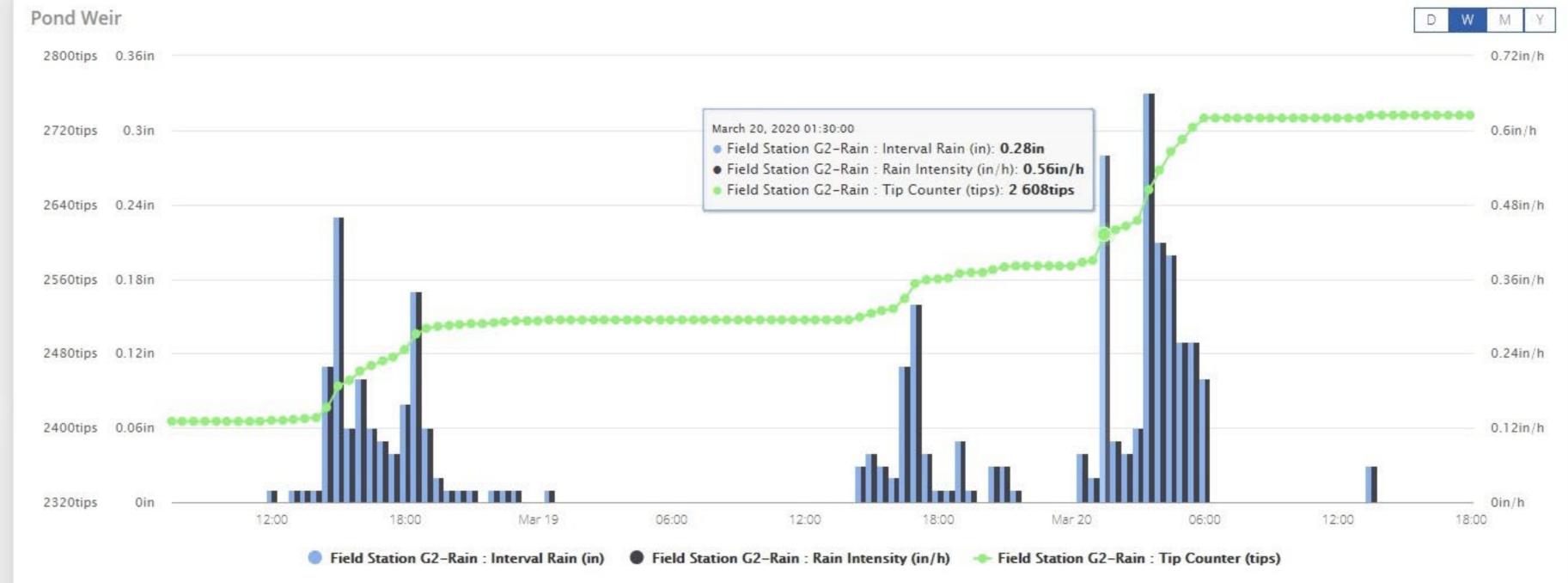
#	Name	Туре	Status	Event Time
1	Total Rain > 1 in (2hrs)	Alarm	Normal	2020-02-04 13:06:58
2	G2 Rain Low Power	Alarm	Normal	2020-03-05 19:00:00
3	Weather Station X2 Low Power	Alarm	Normal	2020-02-09 10:40:00

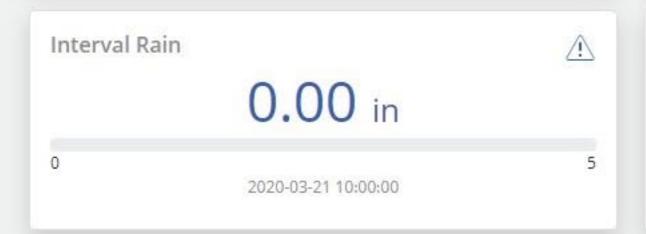


DASHBOARD ADMIN ▼ GALLERY















G2 Rain Dia	G2 Rain Diagnostics							
Status	Parameter	Value	Sample Time	Quick Alert				
0	Input Power (V)	6.4	2020-03-21 08:00:00	<u>^</u>				
0	Internal Temperature (C)	-0.14	2020-03-21 08:00:00	<u>^</u>				

Alarms							
#	Name	Туре	Status	Event Time			
1	Total Rain > 1 in (2hrs)	Alarm	<ul><li>Normal</li></ul>	2020-02-04 13:06:58			
2	G2 Rain Low Power	Alarm	Normal	2020-03-05 19:00:00			



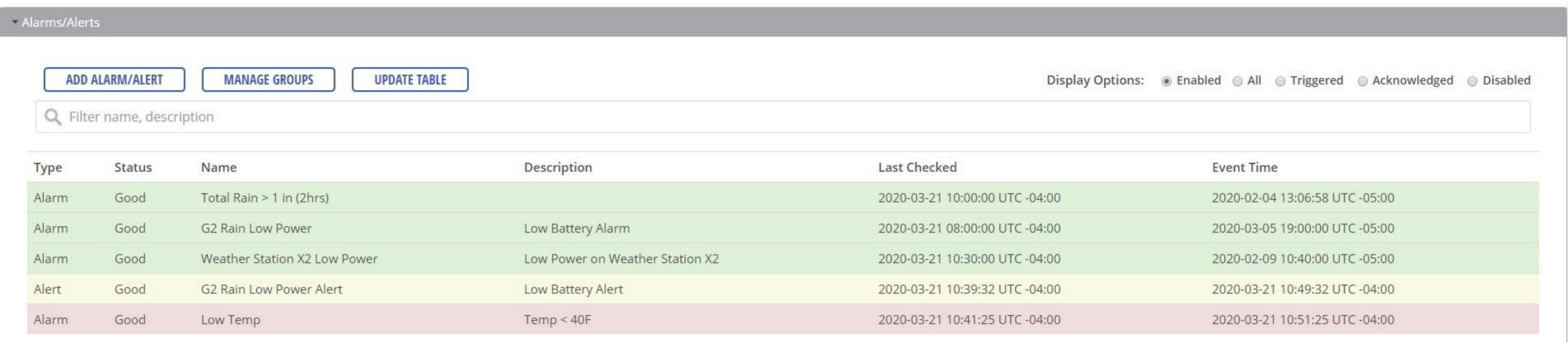
DASHBOARD

REPORT ▼

ADMIN -

GALLERY

### Alarms/Alerts



#### ▼ Rain Alerts

ADD RAIN ALERT **UPDATE TABLE** 

Display Options: 

Enabled 
All 
Triggered 
Acknowledged 
Disabled

Q Filter name, description

Status	Name	Description	Last Checked	Event Time	
Good	Qualifying Event 2 hrs	Total Rain > 0.1	2020-03-21 10:47:45 UTC -04:00	2020-03-21 10:47:46 UTC -04:00	

### Quick Alerts

### **UPDATE TABLE**

Q Filter username, name

FONDRIEST CENTER FOR ENVIRONMENTAL STUDIES

Send ▼ Date Range Custom

View ▼

Header

✔ Plot

Stat Table

Data Table

Customize

Parameters

March 21, 2020

10:58 AM

Download ▼

Environmental Field Station
G2 Rain Report

March 15, 2020 - March 21, 2020

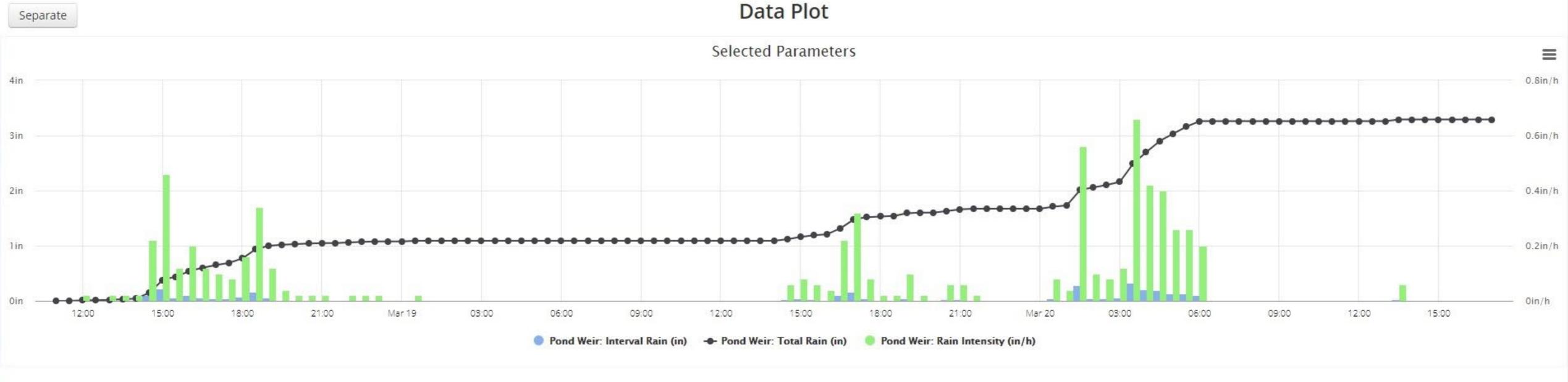
DASHBOARD

REPORT ▼

GALLERY

## Stats Table

Site	Device	Sensor	Parameter	Samples	Min	Max	Mean	Median	Std
Pond Weir	Field Station G2-Rain	3510-1001-004 (0.01 in)	Interval Rain (in)	109	0.00	0.33	0.03	0.00	0.00
Pond Weir	Field Station G2-Rain	3510-1001-004 (0.01 in)	Total Rain (in)	109	0.00	3.29	1.64	1.09	1.01
Pond Weir	Field Station G2-Rain	3510-1001-004 (0.01 in)	Rain Intensity (in/h)	109	0.00	0.66	0.06	0.00	0.10



## Data Table ?

Pond Weir Pond Weir

FONDRIEST CENTER FOR ENVIRONMENTAL STUDIES

DASHBOARD

REPORT ▼

ADMIN -

GALLERY

## **Project Settings**

USEIS			
Name	E-mail Address	Access	?
NexSens	wqdatalive@nexsens.com	Owner	
NexSens Admin 1	admin1@nexsens.com	Admin	<u>Remove</u>
NexSens Admin 2	admin2@nexsens.com	Admin	Remove
NexSens Admin 3	admin3@nexsens.com	Admin	<u>Remove</u>
NexSens Collaborator 1	collaborator1@nexsens.com	Collaborator	Remove
NexSens Collaborator 2	collaborator2@nexsens.com	Collaborator	<u>Remove</u>
NexSens Collaborator 3	collaborator3@nexsens.com	Collaborator	Remove
NEW USER	EMAIL	Admin ▼	ADD
	*User must have an active WQData LIVE account		

## ▼ Project/Site

Configure Project and Site settings

- ► Project
- ► Sites

SAVE

### Device Remote Configuration

Configure device settings

- ► Pond Weir
- ► Pond WS

**WQData**LIVE

nickn@nexsens.com



The Field Station

GALLERY

Upload

### **▼** Filter

## Album The Field Station 📝 🌣

EWC 90004



Flora

Fauna

The Center The main building at the field station



**Training** 

Education

Product Testing

Fondriest staff member installs a weathe...



Miami Valley Schools


Data buoy collects water quality data in re...



weather data and water level data are...



Caterpillar milkweed tussock moth



+ Album




Chiroptera Bat



Deer



Dragonfly Black Saddlebags - Tramea lacerata



Mammal Eastern Chipmunk - Tamias striatus



Mammal Fawn rests and waits for mother's return



Butterfly Male Black Swallowtail - Papilio polyxenes













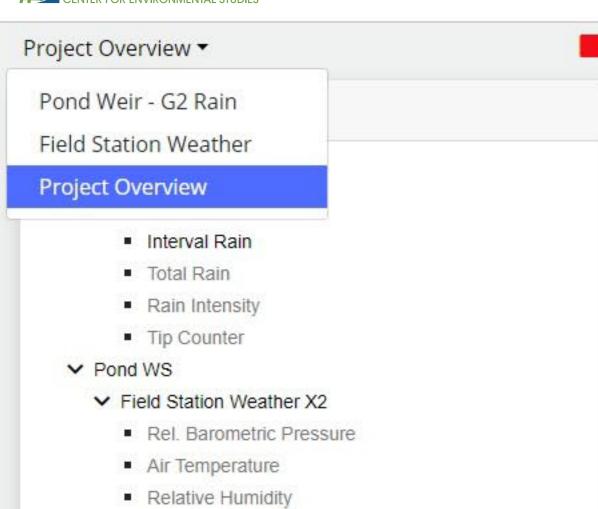




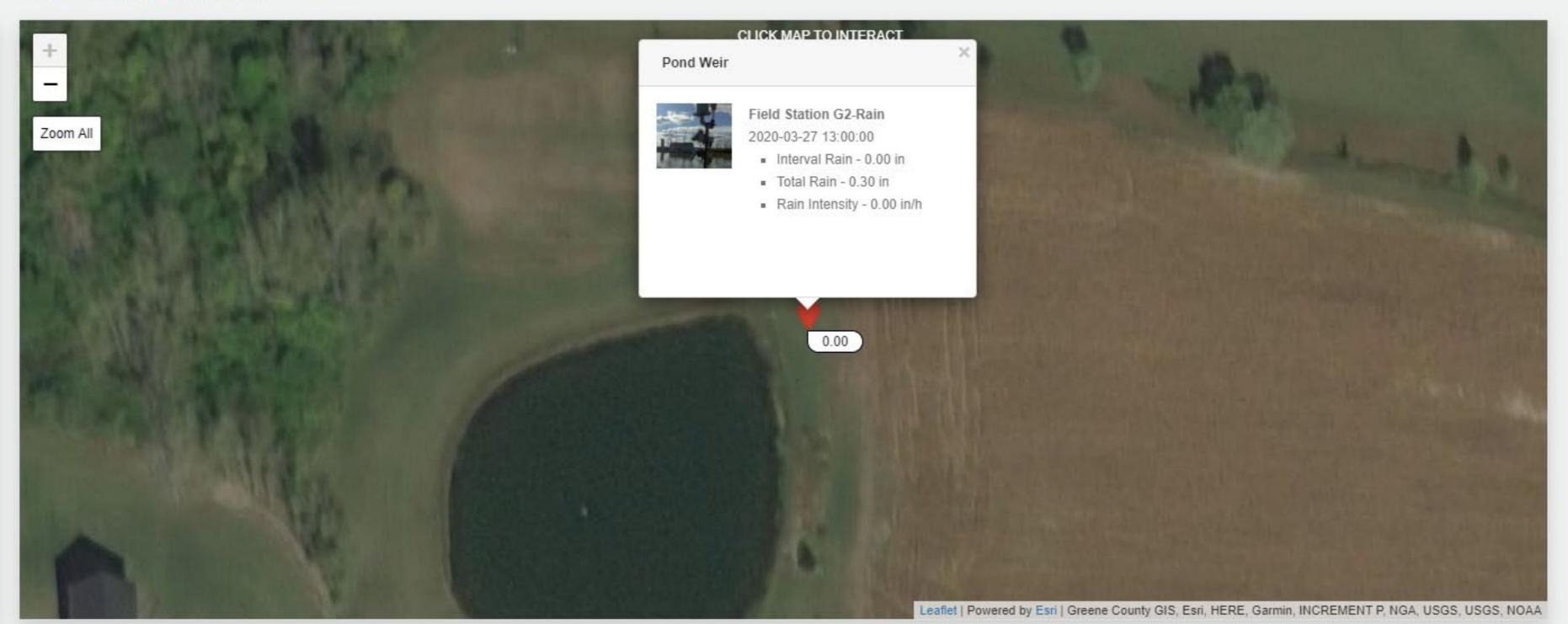
Dewpoint

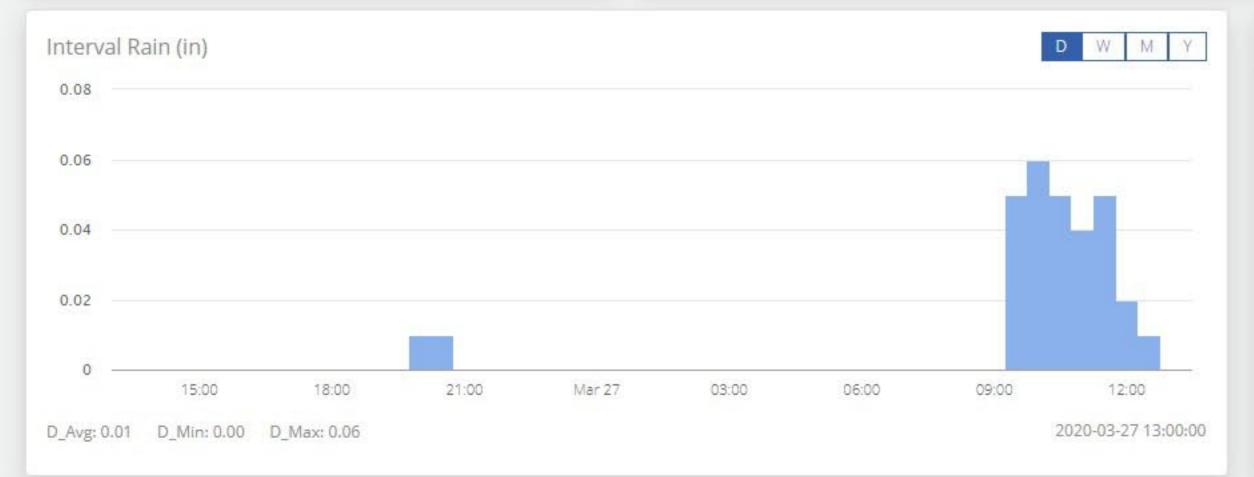
Wind Direction

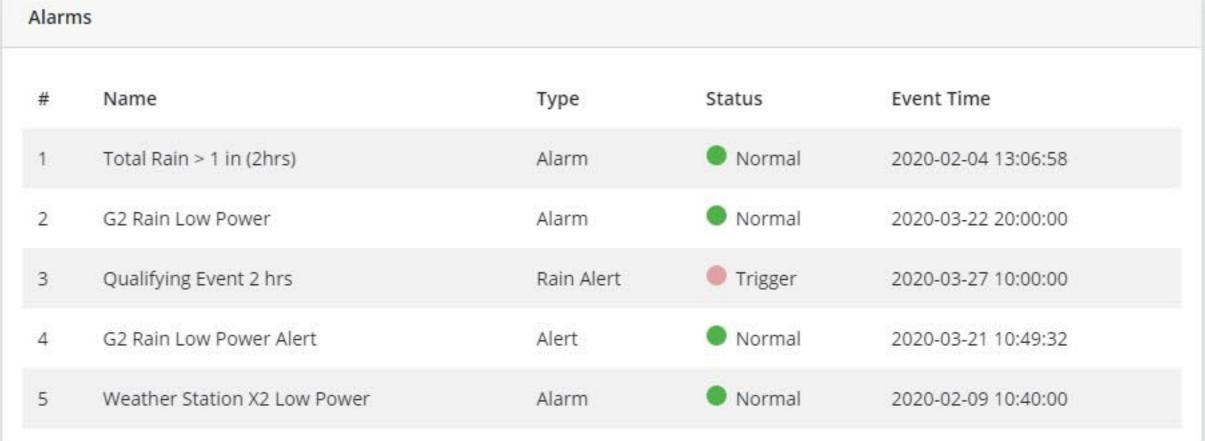
Wind Speed



Pond Weir - G2 Rain in 8 seconds







# Remote configuration

